- 3 welcome
- 4 general information
- 14 organizing committee
- 15 hosting experience
- 19 competition venue & Course
- 24 accomodation
- 27 entries & registration
- 28 provisional program and agenda
- 30 masters event





welcome

The municipality of Vila Verde, in partnership with the Nautical Club of Prado and Portuguese Canoe Federation would like to welcome you to the north of Portugal.

It is a huge challenge for us to host the 2013 Canoe Marathon European Championship and also the Masters Competition. We decided to move forward with this ambitious organization because we are convinced that we gather all the natural conditions and infrastructure designed to achieve this aim.

In parallel, it is our absolute conviction that all the necessary and exceptional conditions will be created so that the competition is placed at the level of the demands, not only for the organization, as well for the athletes, entourages, assistants and for the general public.

Be conscious that Vila Verde will ensure you a competition at the finest level with all the necessary requirements!

We hope to see you very soon in Cavado River. Yours faithfully,

The Portuguese Canoe Federation The Nautical Club of Prado Mário Santos

Horácio Lima

The Mayor of Vila Verde City Hall António Vilela

Event title 2013 ECA Canoe Marathon European Championship

> **Event dates** 6 – 9 June 2013

> > The Country Portugal

> > > City Braga

Municipality-Village Vila Verde - Vila de Prado

general information

About Portugal

Location

Portugal is located on the west side of the Iberian Peninsula, ideally positioned between Spain and the Atlantic Ocean. Portugal's excellent geographical position makes it a stopover point for many foreign airlines at airports all over te country. Portugal has 5 international airports: Lisbon, Oporto, Faro, Funchal (Madeira) and Ponta Delgada (Azores).

With beautiful beaches, vineyards, sophisticated cities, countryinns and palaces, Portugal Invokes a romantic notion

history and cobble-stone roads. considerable number of citizens With such a long sea coast, Portugal has a long term tradition with the water and with water sports, such as Canoeing.

Language

One of the Latin languages, tions in temperature between Portuguese is the third most spoken European language in mean ranges from 25°C in sumthe world and the native ton- mer to about 14°C in winter. countries are scattered all over in Europe (Portugal), in Africa sunshine every year! (Angola, Cape Verde, Guinea--Nissau, Mozambique), in South America (Brazil) and in Asia (East Timor, the younghest naof breathtaking scenery, rich tion on the world). In Portugal, a

are able to communicate in English, French and Spanish.

Climate

Portugal has a sunny climate. There are only slight fluctuasummer and winter; the overall

gue of about 200 million peo- The rainy season begins in Nople. The Portuguese-speaking vember and usually lasts through January. Portugal has 220 the world. Portuguese is spoken days of sun and 3000 hours of



Portugal I.D.

Official name: Portuguese Republic

GPS: 39 30 N, 8 00 W

Founding of the Portuguese State: 1143

Founding of the Republic: 1910 Political system: Democracy

National symbols: National Flag and the National Hymn

Language: Portuguese

Territorial Organization: two autonomous regions (Azores and Madeira), 18 districts

Capital: Lisbon Area: 92.142km

Population: 110.642.836 (July 2007 est.) Active population: 5.523.000 (2004 est.) Currency: Euro, divides into 100 centimes

G-Ross Domestic Product: 155.131 millions Eur (2006)

GDP per capita: 14.654 Eur (2006)

GDP - composition by sector: agriculture 7.9%; industry 25.9%; services 66.2% (2007 est.).

About Vila Verde

Location

The Vila Verde Municipality, located in the heart of the Minho province, makes part of the district of Braga. It is limited to the north by the Ponte da Barca Municipality, to the west by the Barcelos and Ponte de Lima Municipalities, to the east by Terras de Bouro and to the southwest by the Amares and Braga Municipalities, from which is separated by the Homem and Cávado rivers respectively. It is located just a few tens of kilometres from the beaches situated along the maritime coastline between the city of Porto and the Spanish province of Galicia, and it is close to the Peneda-Gerês National Park.

The Vila Verde Municipality has a privileged location, which means that its access doesn't constitute a concern.

It will be in the town of Prado, a parish belonging to the Vila Verde Municipality, that the event will take place. Prado is located next to the Cávado river and beneficiates from privileged conditions for the practice of canoeing, which led to the development of this sport and the coming into existence of the Prado Nautical Club – one of the main drivers of this candidacy. Climate

Characterized by rainy winters and hot and dry summers, Vila Verde beneficiates from a moderate climate, with average annual temperatures of 15° C.

Vila Verde Municipality I.D.

Total area: 228,7 Km

GPS: 41°39'05.42"N 8°26'09.37"W

Territorial organization: municipality with 58 parishes Total residente population: 46.000 inhab 46.579





Due to its ancient times and cultural richness, the Vila Verde Municipality has a vast patrimony, which results from archaeological remains, religious and civil architecture, typical rural scenarios, ethnographic aspects of popular culture, craftwork, traditional gastronomy, green landscape and the rivers that cross it. Parties and church fairs constitute one of the numerous expressions of the religiosity of its inhabitants. These celebrations are characterized by religious and pagan manifestations, which live in communion and complethese festive and religious events take place throughout the year at chapels and churches of the municipality and demonstra-

te, by themselves, the dynamic and religiosity of these people committed to preserving their cultural heritage and to transmitting to the new generations their way of living and feeling. ment each other. About 150 of The weekly, bimonthly, monthly and annual street-markets, the cultural events and the different thematic exhibitions reveal the strong commitment towards the

cultural, social and economic development of the region. The craftwork occupies more and more an eminent position in the municipality due to its growing economic relevance, to the preservation of ancestral manufacturing techniques and to the innovative conception of other products.

The «Lenços de Namorados» (love's handkerchief), a true ex--libris of this region, the articles in linen, the weaving, the miniatures and wood toys, the oxen yokes, the musical instruments, the pottery, the hand painted ceramics and the granite pieces de products.

The pudding ((Abade de Priscos)), from the known «Papa dos cozinheiros - Abade de Priscos», original from the parish of Turiz and

that became famous due to his highly prized culinary qualities, is one of the delicacies which forms part of our gastronomic heritage and that you should taste. The «Pica-no-chão» is another trump card of the municipality, which led Vila Verde to register the brand 'Capital do Pica-no--chão'.

It is in this context that the municipality invests and centres its development. That's why there are so many events putting in evidence this richness, such as: event «Namorar Portugal» (in February), Festas Concelhias em Honra de Sto. António (in are some examples of handma- June), Festa das Colheitas - Feira Mostra de Produtos Regionais e Festival Gastronómico (in October) and 11 gastronomic weekends, where you can find the pudding Abade de Priscos and

the Pica no chão.

The natural patrimony of the municipality provides many leisure activities, including, amona others, walking, jeep tours, mountain biking and hunting. The Cávado and Homem rivers offer excellent conditions for the practice of canoeing and sport fishing and have wonderful fluvial beaches on the rivers' banks.

Finally, when visiting Vila Verde, take the change to rest in the rural tourism houses at your disposal in order to feel with more intensity this cosy rural ambience. Vila Verde is situated very close to the city of Braga (13km), the city of Guimarães (38km) and the Gerês mountain (54km), places of obligatory visit in this region of Portugal.

With more than 2000 years of history and located in the North region and the subregion of Cávado, the city of Braga is the district's capital and also the centre of the Greater Metropolitan Area of Minho (GAM). It is the third biggest city of the country, with 14 municipalities and 800 000 inhabitants.

Located in the heart of the Minho province, Braga finds itself in a region of transition from east to west, between mountains, forests, huge valleys, strips of land, plains and green fields. Lands constructed by the nature and moulded by the man.

Braga is characterized by its re- GUIMARÃES ligious architecture. In the city centre, it is notable the Cathedral of Braga (Sé de Braga) that combines different styles from the roman to the baroque. Des-

sus do Monte Church and the Sameiro Church compete with it due to their location, which offers a panoramic view of the city. The predominance of the baroque style in the churches of the city granted it the name of «baroque city». Already at the limit of the city's borders, it is remarkable the Church and Monastery of Tibães that belonged to the Benedictine order and that have been subject to restorations. In the historical centre, it can also be seen many buildings from the 18th century and the Sta. Bárbara Garden, constructed under the rules of the romantic style.

Guimarães is located 38km from Vila Verde (30 min). To get there just follow the direction of Braga and, after, the A11 highway to-

Guimarães is considered the cradle of Portuguese nationality, because it was here, according to what says the tradition, that was born and was baptized the one that, in 1179, it would come to be crowned the first King of Portugal, D. Afonso Henriques. Furthermore, it was in Guimarães that took place the Batle of S. Mamede, which gave victory to D. Afonso Henriques, thus, enabling him to gain independence for the Condado Portucalense from the Kingdom of León and paving the way for the founding of the Portuguese Nation.

The city of Guimarães rises in a valley from the bottom edge of the Santa Catarina mountain - Penha mountain, a place of mass pilgrimage during summer, from the top of which you get a view until the sea. Besides a unique natural landscape, this numents, caves, viewpoints, a camping park, a mini golf field, a touristic mini train, an equestrian centre, places for walking and picnics. Visitors can reach the Penha mountait by clabe car, which is located close to the historical centre.

The city's connection to the foundation of the Portuguese nationality, the building techniques here developed during the Middle Age and the fact

that the city illustrates the evolution of different types of construction from the 15th to the 19th centuries contributed for the inscription of Guimarães' historical centre in the UNESCO List Of World Heritage Sites in December 2001. The re qualification to which this area was subject helped turning the historical centre of Guimarães a pleasant space with many students, locals and tourists. Here there are many cultural and re-

creational activities, especially during summer, which turn the city centre even more attractive. In the historical centre, you can find some monuments as the Nossa Senhora da Oliveira church and the Padrão do Salado (a Gothic shrine), and very close from here you can visit the Guimaraes Castle and the Palace of the Dukes of Bragança.







GERÊS

The Vila Verde Municipality is close to the Peneda Gerês National Park, at a distance of some 54km.

a giant amphitheatre of nature, where the purest of natural resources remain intact, as well as the variety of fauna and flora, its almost savage corners, hide wild horses, boars, wolves, badgers, otters, roebucks and the famous, but rare, royal eagle, but also lookouts and waterfalls. Today, it shares its stage with adventure tourism, where nature walks, hikes, trails and horseback riding, along with radical sports, are attracting more and more followers.

Among the trails available stands the Roman Military Road. This part of the XVIII road (classified as national Patrimony) of The Park belongs to the Terras de

Antonino's Itinerary, that linked Bouro Municipality that is cros-Bracara Augusta (Braga) to Asextraordinary roman archaeological complex that maintains, bridges, walls, houses and the peninsula, many of which exhibit inscriptions that date between the 4th century D.C..

There's also a selection of Pedestrian trails "On the Path of Miguel Torga", which place nature region, all year! lovers in direct contact with the ches. In simultaneous, it presents tuguese literatures great talents, local cuisine. whom over four decades explored local landscapes, fountain difficulty will be choosing!

sed by the Cávado and Homem turica Augusta (Astorga), is an rivers, where the conditions for the practice of nautical sports are especially relevant. The Rio practically intact, along its 30km, Caldo Marina with its access to the Caniçada Lagoon, nauti-Peneda-Gerês National Park is largest collection of epigraphic cal sports associations, pleasant milestones in the north-eastern restaurants and esplanades, is a place of choice. There are 689 hectares of navigable waters, the end of the 1st century and thanks to the Rio Caldo Vessel, a recreational boat that offers an original touristic-environmental trip. A fun way to discover the

> land's natural and patrimonial ri- You can also visit the Ethnographic Museum, relax at the Gerês itself as a tribute to one of Por- Thermal Springs and sample the

> of his inspiration. Offering more If you are spending an extended than dozen different routes, the stay in the region, you might also like to visit Viana do Castelo, Ponte de Lima and Porto.

In order to reach Vila Verde (Prado) you have to travel, preferably, to the Oporto airport, thought you can also fly into the Lisbon airport.

GPS: N 41°14′19", W 8° 40′14", N 41 14.328 W 8

the heart of the industrial north of the country,

Porto – Vila Verde (Vila de Prado)

This will be the official airport of the organization

GPS: N 38° 46' 12", W 9° 07' 41"

tal of Portugal, is the busiest and most

Lisboa – Vila Verde (Vila de Prado)

- 305Km; continue through A3 highway in direction of Braga - 52Km; once in Braga, take the exit






organising committee



ORGANISING COMMITTEE



hosting experience

Portuguese Canoe Federation

The Portuguese Canoe Federation has a high experience in International Competitions organization. Especially in Marathon, we are proud about our past in International competitions, like Crestuma Marathon, and the 2009 Marathon World Championship.

This was one of, if not the most, competitive and well organized marathon competition in years, and became the proof of our potential as organizers.

Also, the National Marathon Championships are usually organized in the venue and has more than 500 athletes in a two days race.

Our Officials, staff and other human resources are very well prepared to deal not only with this venue, but also with the number of persons involved in the Europe Championships.



Prado Nautical Club

Prado Nautical Club is a cultural, recreational and sports association, founded in 24th February 1982, whose statues were published in the Diário da República No 99, Series III, 29th April 1982, and whose subsequent amendment was published in the Diário da República No 287, Series III, 14th December 2000. The Club holds the status of public utility entity since 5th February 2002.

Its main activity consists of the practice of CANOEING, in its training, recreational and competitive aspects. At the moment, the Club has approximately 500 effective members.

The Club's facilities are located in Avenida do Cávado, Faial, in the town of Prado, in a site whose building lease was definitively granted to the Club by the Vila Verde City Hall.

The town of Prado plays a leading part in the Portuguese ca-

noeing landscape due to the exceptional natural conditions for the practice of this sport and due to the action taken by the Prado Nautical Club, successor of the Rowing and Canoeing Schools (formed in the mid--1960s) of the old Mocidade Portuguesa (Portuguese Youth) and of the old Rowing and Canoeing section of the Prado Sports Group.

The growing adhesion of young 500m category; Silvestre Pereipeople to the practice of Canoeing, as result as the continuous action taken by the Prado Nautical Club in the training Luísa Azevedo and Susana Peand dissemination of this sport, places the Club as an important reference at regional and an Championship, in the Senior even national level.

The Club's participation in countless canoeing competitions held throughout the national 27 territory makes it the best means of dissemination of the town of Prado and the municipality in all the country.

currently the best sporting performance of the municipality of Vila Verde and one of best of the municipality of Braga. Its athletes take often part in world and European championships, Olympic Games and International regattas. It should be noted that the athletes António Brito and Rui Fernandes won a silver medal at the Indoor World Championship, in the Junior K4 ra won a silver medal at the Canoe Marathon World Cup, in the Senior C1 category; and reira won a bronze medal at the Canoe Marathon Europe-(Women) K2 category. Also worth emphasising, the presence of Rui Fernandes in the Barcelona and Atlanta Olympic Games, as well as the presence of Silvestre Pereira in the Atlanta Olympic Games.

It should also be underlined the The Prado Nautical Club has career of Emanuel Silva, who

won the gold medal at the Indoor World Cup, in the Junior K1 500m and 1000m categories, and the bronze medal at the European Junior Championship in 1000m. As a cadet, he won the gold medal at the Spanish Winter Championship and he has taken part in European and world championships in the Athens and Beijing Olympic Games having achieved excellent results. Finally, in the London Olympic Games Emanuel Silva won a silver medal in the

Fernando Pimenta.

It must be taken into account the growing activity of the Club in terms of sport, but also, and mainly, in social terms, especially considering the actual problems which ravage the youth (drugs, alcohol, prostitution, unemployment, failure at school).

The protocols on cooperation concluded with Primary and Secondary schools of Prado, in order to promote and provide children a first experience K2 1,000m canoeing race, with with this sport, turn possible the

practice of canoeing by these students (about 150 children) free of charge. As an interdisciplinary area of the subject Physical Education taught in the Secondary school of Prado, the practice of canoeing provided by the Club contributes for the extensive range of activities at students' disposal.

In order to attain the sports and social objectives pursued, the Prado Nautical Club formed a technical team to monitor continuously the students, as well as the competition athletes.



2012 - Canoe Marathon National Championship;

2011 - Canoe Marathon National Championship;

2010 - Canoe Marathon National Championship;

2009 – National Championship Hopes;

2007 - Canoe Marathon National Championship;

2006 – I Canoe Marathon National Championship;

the Prado Nautical Club has 2005 – Il Canoe Marathon National Championship;

2004 – Il Canoe Marathon National Championship;

noeing to an average of 85 Long distance Regional Championship;

Indoor Regional Championship;

In the last olympic cycles,

provided the practice of ca-

a big association, has also ex-

perience in the organization

of big sports competitions at

national and regional level.

Thus, in the last years, among

the organization of innumera-

ble sports events, the most re-

levant are the following:

federated athletes.

The Prado Nautical Club, as 2003 – I Canoe Marathon National Championship;

2002 – I Canoe Marathon National Championship;

2001 – Long distance National Championship Cadets/Infantile;

2000 – Il National Championship Young Promises;

In 2008, as a result of the intervention for enlargement and reorganization to which its sports

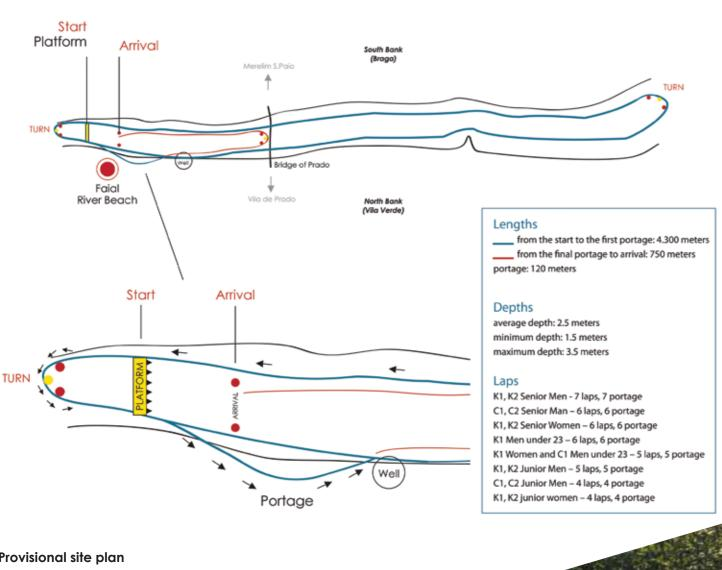
facilities were subject, the Club didn't organize national competitions, since, in this case, the ideal conditions for those competitions to be carried out were not met.

competition venue & course





Control access	D. Lunch tent	H. Teams boats	L. Medical room	P. Podium	T. Portage
A. Camping	E. Teams and org. parking	I. Teams tents	M. Press room	Q. 2nd boat control	
B. BUS parking	F. Technical area	J. Free scale/boat control	N. Stands	R. Cerimony preparation	
C. Comercial zone	G. Trailers parking	K. ECA Office	O. Red Cross	S. Finish tower	





Spectators

leisure. This will include entertainment, food and beverage kiosks, activities for the public to enjoy.

Grandstands

There will be a temporary stand dia and VIP's zones, including the special stand.

Food

This service, located in the public and VIP area, will be made with Additional Information the local Café/Bar.

Information

be set in 2 steps: a. In the teams limited area

b. In the public area

Merchandising

sing of the event that will be avai- Language

Event Broadcast

Boat rental

NELO

Embassy or consulate regarding the race.

press center for local and international media with all conditions.

Daily news and other important Medical support nEC2013.com

Also add our official Facebook the the public stands com/EcaCanoeMarathonEuro- ambulances and paramedics peanChampionship2013

gation, we will provide Volunteers Championship 2013.

Immigration and Custom authorized athletes go into the the athletes will have a card and All participants are kindly reques- must be showed at the venue entrance to prove that they are in

The security plan will be practice

Anti-doping control

The Doping control will be provide tities ADOP.

At the venue, it will be located in

CAR RENTAL

petition will be able English. All the rental company partner. You can

cess to information to all the dele- : ECA European Canoe Sprint

accomodation

About accomodation

For this event the OC have made partnerships with several hotels in Braga City.

Hotel Melia Hotel Mercure Hotel Ibis Hotel Lamaçães


Category 1

Hotel Meliã Braga

The Meliá Braga Hotel & Spa adds an impressive new dimension to Braga's accommodation portfolio. Located a 5-minute walk from the city's historic centre, this newly-built 5-star hotel has 182 modern rooms, including 20 connecting rooms, 20 executive suites with kitchenette, a presidential suite and 2 rooms specially adapted for handicapped guests, all fully equipped with an LCD cable TV, mini-bar, safe-deposit box, broadband Internet access, air-conditioning and private bathroom. The 150-seat "El Olivo" restaurant offers show-cooking and various themed buffets, while the 1st-floor bar serves tapas, light meals and cocktails to the sound of live musical entertainment. Specialising in massage and beauty therapy, the hotel's El Spa features a gym, sauna, Jacuzzi, Turkish bath and various health treatments. Covering 750 square-metres of space, the on-site congress centre has 7 multi-purpose meeting rooms and a business centre.

Av. General Carrilho da Silva Pinto, nº 8, Tenões, 4715-380 Braga www.meliabraga.com | melia.braga@solmeliaportugal.com Tel. + 351 253 144 000 | Fax. +351 253 144 009





Hotel Mercure

The Mercure Braga Centro hotel is located a few minutes from the city center, 547 yards (500 m) from the famous Sé cathedral and 1.9 miles (3 km) from the Bom Jesus sanctuary. Whether here for business or leisure, relax in one of our 128 rooms and suitesfeaturing LCD TV, hairdryer and free WIFI. You can also take advantage of our excellent facilities, such as the restaurant, bar and gym. The hotel also has an indoor car park for 250 cars and 3 modern, fully equipped meeting rooms for 150 people.

Praceta João XXI, 4715-036 - BRAGA www.mercure.com | h8308@accor.com Tel. +351 253 206 000 | Fax. +351 253 206 010





Category 2

Hotel Ibis

The Ibis Braga hotel is exceptionally located in the center of Braga, close to a range of historic attractions, such as Braga Cathedral, various museums and the Bom Jesus Nature Park. Relax in one of the 72 contemporary rooms of this entirely non-smokinghotel or in the bar and enjoy our services, including Wi-Fi Internet access, 24-hour snack service and paying private indoor car park. The Ibis Braga also has 3 conference rooms.







Category 2b

Hotel Lamaçães

The Lamaçães Hotel is located in the city of Braga, near the University of Minho, with excellent access, you found the Lamaçães Hotel with 52 rooms, 4 of them eqquiped for

It is part of Verd'Hotel since 2004. It is a recent hotel that answers with modern norms and exigences that offers to you, the quality and good services in a calm and pleasant environment.

Following the advent of new technologies, the Hotel places at your disposal access Internet in all the rooms.

During your stay you will enjoy an high quality service ensured by a team of profissionnals qualified, that it will be dedicated to you for having a pleasant stay.

Avenida D. João II N°75, 4715-313 Braga www.hotel-lamacaes.com | info@hotel-lamacaes.com Tel. +351 253 603 680 / 919 668 256 | Fax. +351 253 603 689





Prices

with full board.

at chosen hotel.

Category 1 Double - 90

Single - 110

Category 2 Double - 70

Single – 90

Category 2b Double - 65

Single – 85

All participants (athletes, coaches, attendants, functionaries) have also included:

- accreditation card
- shuttle bus: on the competition days according to the timetable to be published;
- training bus running from 11th June according 25% to the timetable to be published;
- security service at the course;
- medical care at the course;
- fees for the use of the regatta course and its Account Details facilities;
- bottled water and coffee during competition All payments has to be done to the following Acdays.

The participation fee does NOT include:

- Transfer from and to the Airport

In case if hotel is booked independently, instead of through Organizing committee, then all team members of that national federation will have to costs must be worn by the remitter pay a participation fee of 30,00 Euros per person No credit cards payment will be accept. per day. This fee does not include bus transfers from and to the Venue, daily.

All team members have to pay for the Airport transfers.

Terms of Payment

The prices below are per person and per day 30 % of the total cost has to be paid before 21th of February 2013

Lunch will be at the venue. Breakfast and Dinner 75% of the total cost has to be paid before 23th of April 2013

> 100% of the total cost has to be paid before 24th of May 2013

> No reservations are made until 30% is paid. The organization may cancel any reservation if no regular payments are made.

> No Transport from the airport is guarantee or accreditation cards will be given without 100% payment has been done.

Cancelation Terms:

Until 60 days before the arrival – Refund 100% Until 30 days before the arrival – Refund 50% From 29 to 15 days before the arrival – Refund

Minus 15 days before the arrival – No Refund

Beneficiary: Federação Portuguesa de Canoa-

IBAN: PT50 0010 0000 2597 5600 0067 2

SWIFT/BIC-BBPIPTPL

Payment has to be done in Euros and all bank

entries & registration

DAY	TIME	ACTIVITY	LAPS
Thursday June 6	14:00	Team leaders meeting	
	00:00 00:00	Assemble for Opening Ceremony Opening Ceremony	
	09:00 09:25	Start raft marshalling juniors Raft marshalling closing	
Friday June 7	09:00 09:33 09:40	K1 Men Juniors K1 Women Juniors C1 Men Juniors	5 4 4
	11:15 11:40	Start raftmarshalling Raft marshalling closing	
	11:45 11:50	K1 Women u23 C1 Men u23	5 5
	14:15 14:40	Start raft marshalling juniors Raft marshalling closing	
	14:45	K1 Men u23	6

provisional program & agenda

DAY	TIME	ACTIVITY	LAPS
Saturday June 8	09:00 09:25	Start raft marshalling juniors Raft marshalling closing	
	09:30 09:33 09:40	K2 Men Juniors K2 Women Juniors C2 Men Juniors	5 4 4
	11:15 11:40	Start marshalling closing Raft marshalling closing	
	11:45 11:50	K1 Women C1 Men	6
	14:15 14:40	Start raftmarshalling Raft marshalling closing	
	14:45	K1 Men	7
			•••••
Sunday June 9	09:00 09:25	Start raftmarshalling Raft marshalling closing	
	09:30 09:35	K2 Women C2 Men	6
	12:00 12:25	Start raftmarshalling Raft marshalling closing	
	12:30 15:15	K2 Men Closing Ceremony	7

COMPETITION TIME SCHEDULE

MASTERS SCHEDULE

DAY	Nr	TIME		AGEGROUP	LAPS
June 5 (Wednesday)		08:30	Briefing	(IF NECESSARY SEE NOTICE BOARD)	
		09:00	K1 women	55-59	4
	2	07:05	K1 women	60-64	4
	3	09:10	K1 women	65-69	4
	4	09:15	K1 women	>70	4
	5	09:20	C1 men	55-59	4
	6	09:25	C1 men	60-64	4
	7	09:30	C1 men	65-69	4
	8	09:35	C1 men	>70	4
	9	09:40	K1/V1	Disabled	2
		10:45	Prizegiving	Start with the youngest	
				group K1 women	
	10	11:15	K1 men	55-59	4
		11:20	K1 men	60-64	4
	12	11:25	K1 men	65-69	4
	13	11:30	K1 men	>70	4
	14	11:35	K1 women	35-39	4
	15	11:40	K1 women	40-44	4
	16	11:45	K1 women	45-49	4
	17	11:50	K1 women	50-54	4
	18	11:55	C1 men	35-39	4
	19	12:00	C1 men	40-44	4
	20	12:05	C1 men	45-49	4
		12:10	C1 men	50-54	4
	21	13:45	Prizegiving	Start with the youngest	
				group K1 men	
	22	14:00	K1 men	35-39	5
	23	14:05	K1 men	40-44	5
	24	14:10	K1 men	45-49	5
	25	14:15	K1 men	50-54	5
		16:00	Prizegiving	Start with the first group	

DAY	Nr	TIME		AGEGROUP	LAPS
June 6 (Thursday)		08:30	Briefing	(IF NECESSARY SEE NOTICE BOARD)	
		09:00	K2 women	55-59	4
	2	09:05	K2 women	60-64	4
	3	09:10	K2 women	65-69	4
	4	09:15	K2 women	>70	4
	5	09:20	C2 men	55-59	4
	6	09:25	C2 men	60-64	4
	7	09:30	C2 men	65-69	4
	8	09:35	C2 men	>70	4
	9	09:40	K1/V1	Disabled	2
		10:45	Prizegiving	Start with the youngest	
				group K1 women	
	10	11:15	K2 men	55-59	4
		11:20	K2 men	60-64	4
	12	11:25	K2 men	65-69	4
	13	11:30	K2 men	>70	4
	14	11:35	K2 women	35-39	4
	15	11:40	K2 women	40-44	4
	16	11:45	K2 women	45-49	4
	17	11:50	K1 women	50-54	4
	18	11:55	C2 men	35-39	4
	19	12:00	C2 men	40-44	4
	20	12:05	C2 men	45-49	4
	21	12:10	C2 men	50-54	4
		13:45	Prizegiving	Start with the youngest group K1 men	
	22	14:00	K2 men	35-39	5
	23	14:05	K2 men	40-44	5
	24	14:10	K2 men	45-49	5
	25	14:15	K2 men	50-54	5
		16:00	Prizegiving	Start with the first group	
		12:00	Prizegiving		
		16:00	Prizegiving		

About Masters Event

The masters race will be organized between 5 and 6th June 2013, as usual.

All Masters registration and entries are made in the same online portal as for European Championship event. National federation will have to choose the masters race and fill the entries and accreditations in the same way.

No entries will be accepted if not coming from national Fede- It is possible to have lunch at Payment has to be done in Euros ration of the athlete

The organization will not cover or promote any type of accommodation or transport for the participants. We think that the best option is for everyone deal with they one arramenbts.

find the best options in Braga, Vila Verde or Prado.

There will be a participation be given, without 100% payfee for all masters: 50 euros per ment confirmed. event per person.

This will include:

- Event participation
- Security & First Aid
- Car and trailer Parking
- Accreditation
- Camping on site.

the regatta course from 4 to 6th June 2013 for all masters participants. The price will be 12 euros No credit cards payment will be per persons per meal. Lunch tickets can be bought in the day before, at info point, or by email to the OC.

We are available to help you The participation fee has to be paid, before arrival. No accreditation and boat numbers will

Account Details

All payments has to be done to the following Account

Beneficiary: Federação Portuguesa de Canoagem

IBAN: PT50 0010 0000 2597 5600 0067 2

SWIFT/BIC-BBPIPTPL

and all bank costs must be worn by

In addition to the touristic su-siting, exploring and learning mainly on familiar hospitality, in ggestions made in Chapter 2 of this document, the O.C. prepared an itinerary/route throughout Vila Verde, to allow this region has to offer.

Vila Verde


Passion, Adventure, Flavors, Discovery, Fun

about Vila Verde can be a the beauty of the surrounding surprising experience, by allowing history and art to speak about the architectural and guests to experience the best intangible heritage, throughout the love manifestation contained in the "Valentine's Handkerchiefs" (lenços dos Itinerary – Ways of Romance, in namorados), embroidered, in time, by passionate young girls.

> It is also a great opportunity to be surprised by the rural tou-

countryside, in the gastronomy (jams, cheese and juices made with natural products from their own homes and that are served at breakfast for guest tasting), in local architecture and traditions, as well as in a diverse range of entertainment activities.

masters event



Social program

Designation: Ways of Romance in Vila Verde.

Product group: Cultural and landscape touring.

Product justification: Vila Verde's main brand image is the Valentine Handkerchiefs, which are related with a vast and rich tangible and intangible heritage, spread throughout the 58 parishes.

Product description: Implementation of an itinerary in the municipality of Vila Verde in particular to the cultural heritage of religious and civil nature, with the inclusion of various touristic entertainment activities.

Location: Parishes of Vila Ver-

Schedule

Open all year round. However, it's recommended on the long weekends.

Program description

Day 1

Starting place / still to be defined.

Show up 30 minutes before departure time (time and place still to be determined). Starting woth personalized greeting and accommodation service on the bus. Departure to the Craft Alliance, followed by a visit to the Regional Cheese Production Factory Monhos Novos (New Mills). Visit to the Museum of Sacred Art of Pico de Regalados. Wine tasting at Quinta do Pico.

Visit to Mixões da Serra, followed by a visit to the Wolf Trap in Gondomar. Lunch at a local restaurant where one can taste the county's main gastronomic delicacies Pica no Chão (chiken Blood Rice, an exotic and delicious Portuguese recipe) and Abbot of Priscos pudding. Visit to the Municipal Stadium, Sgooting Range and Municipal Leisure Complex. Departure to Vila de Prado. Visit to the Bridge and Pillory of Prado. Dinner at a local restaurant with a folklore group. END OF THE VISIT.

Day 2

Starting place / still to be defined.

Show up 30 minutes before departure time (time and place still to be determined). Personalized greeting services and accommodation on the bus. Visit to the Tower House, a magnificent example of Baroque architecture and religious architecture and religious architecture of the period of the Estado Novo. Following is the Church od Soutelo and the Sanctuary of Our Lady od Relief and the House of Alms to know the Legend of the

Snakes. Lunch at a local restaurant with traditional animation. Departure to Penegate Tower, built in the sixteenth century that had as its agent Mem Rodrigues de Vasconcelos, Captain-General of the castle of Guimarães, whom, after obtaining a royal license form D. Dinis on 5th of 1322, began its construction. Visit to the Lusitana Equestrian Academy of Art. This will be the ideal moment to delight yourself with a body and mind renewal at the SPA od Mercy and get caught up in an inspiring atmosphere,

full of unique and unforgettable moments, through the magic of light scenarios, scents, the touch of soft delicate hands, the sound o water drops and the touch of the essential oils. Before a brief passage through Teciborda, where if you desire you may purchase a piece of regional craft to always have Vila Verde near you. Dinner at a local restaurant with folklore group. END OF VISIT.



Resources to integrate in the itinerary

Sta António Municipal Events1 Location: Vila Verde Key features: Concerts, traditional village party, concertina meetings, regional tavern, etc..

Aliança Artesanal (Craft Alian-

Location: Vila Verde

Key features: The Moinhos Novos (New Mills) Farm is a company specialized in the production of artisanal goat cheeses, the result of a great work of research and experimentation.

Museu de Arte Sacra de Pico de Regalados Location: Pico de Regalados Key features: Sacred art museum.

Quinta do Pico Location: Vila do Pico de Reaa-

Key features: Wine tasting and Equestrian Centre.

Fojo do Lobo Location: Gondomar

Key features: The wolf trap of Gondomar, considered one of the largest traps in the Iberian Peninsula, has two ditches and a wall with a length at about 2km. The constant attacks from wolves to livestock and the insecurity among the population led to the construction of this wolf trap.

Santo António de Mixões da Serra Location: Valdreu Key features: Viewpoint; Animal blessings.

Municipal Stadium visit Location: Vila Verde

Key Features: The Municipal Stadium of Vila Verde is a modern infrastructure created to be at the service of sports training and it's prepared for pratices State). and games of football and soccer, clubs, associations and in- Soutelo's Mother Church formal groups, offering a bench Location: Soutelo with capacity of 3000 people, a weight room for athletes and a synthetic turf.

Complexo de Lazer Municipal Location: Vila Verde Key features: The Leisure Complex of Vila Verde is equipped with a spacious and very mo- Nossa Senhora do Alívio dern gym with more than 20 modern weight training machines and cardio-fitness, a 25 me- Snake Legends. ter pool for swimming and water aerobics, a pool for children, 2 rooms for Beat Attack, Beat Combat, Beat Pump, Beat Step, Beat Limit, Cardio Beat, Beat Cycle and K1, sauna, bar and lounge with panoramic view. Outside there are two multisport

Shooting range Vila Verde

tennis and soccer.

Key features: The Hunting and Fishing Club of Vila Verde. It's consisted of three fields of fire with Olympic rules Pit, Universal Trap, Trap, Double trap, Flight Shooting. Secretariat, the lodge, gunsmith, snack-bar and restaurant.

fields with synthetic turf to play

Ponte e Pelourinho de Prado Location: Vila Verde (Prado's bridge and pillory) Location: Vila de Prado Key features: National Monument and a Public Property of Public Interest; Cávado river.

Casa da Torre (Tower House) Location: Soutelo Key features: It was built in the

eighteenth century, being a magnificente exemple of Baroque-type house - tower of the period of the Estado Novo (New

Key features: Considered as a unique example in the north of the country, with a rich set od stone statues of saints, placed on the walls of the churchyard opposite the façade, to the north of the church.

Location: Vila Verde Key features: Marian Shrine and

Penegate Tower Location: Carreiras S. Miquel Key features: A visit to the Penegate Tower is an excellent opportunity to experience a remarkable example of a medieval tower house.

Equestrian Academy Arte Lusitana Location: Lage Key features: Riding, training, equestrian shows such as games practiced in the court of

Teciborda Location: Vila Verde Key features: Local crafts.

the eighteenth century.

SPA da Misericórdia Key features: Jacuzzi, Scottish Shower, Turkish Bath, Sauna, Vichy Sower, Nutritional Guidance, Dermatology, Fitness, Water Aerobics.

